APPENDIX 12: IMPORTANT VIEWS AND VISTAS



1 - Burgh Island from Folly Hill



2 - Public footpath Folly Farm towards Bantham



3 - Bigbury Golf Club towards Burgh Island



4 - Bigbury Golf Club towards Bantham



5 - Avon Estuary from footpath above Cockleridge



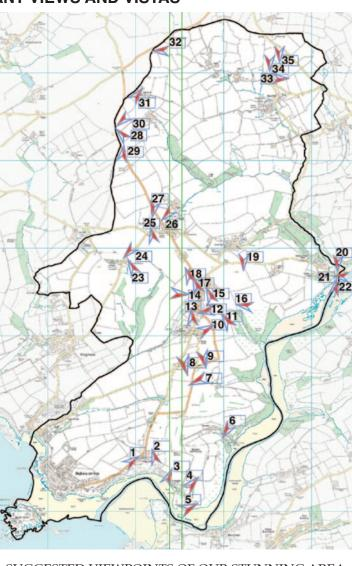
6 - Avon Estuary from New Quay Lane



7 - Avon Estuary from New Quay Lane



8 - Looking North from Cot Lane close to Turtle Farm



SUGGESTED VIEWPOINTS OF OUR STUNNING AREA



9 - From B3392 close to Golf Club looking north



10 - from B3392 looking SE towards Challaborough



11 - Looking SW from footpath SW of Bigbury Village



12 - Footpath 3 looking east towards Doctor's Wood and Dartmoor



13 - South from Bigbury Green



14 - From the Royal Oak PH



15 - Looking south from Bigbury Court



16 - Looking east from east of Doctor's Wood towards Avon Estuary



17 - From B3392 near Ponds Green towards Challaborough



18 - Across pond to Bigbury Village



19 - Towards Dartmoor from Stakes Hill Road



20 - Looking north from Tidal Road including Lime Kiln



21 - Tidal Road



22 - Avon Estuary looking south from Tidal Road





23 - SW from C252 north of Houghton Farm



24 - Looking west from C252 north of Houghton Farm



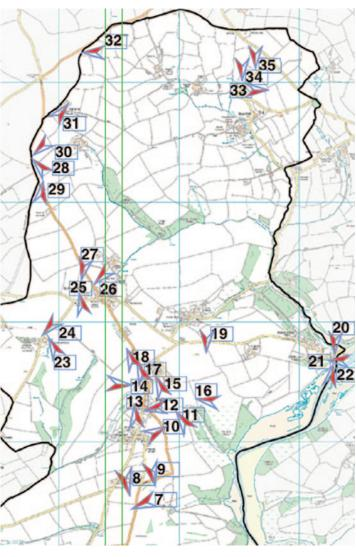
25 - Footpath to south of Waterworks, St Ann's Chapel



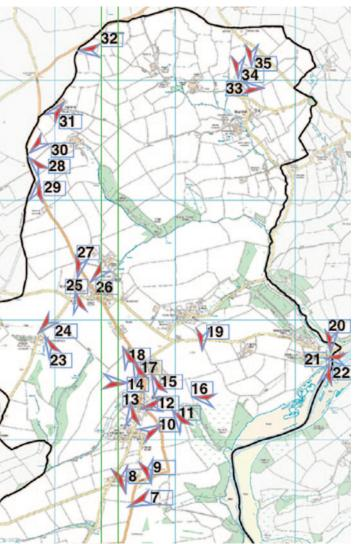
26 - From B3392 north of St Ann's Chapel towards Holwell Farm



27 - Looking NW from B3392 north of St Ann's Chapel



SUGGESTED VIEWPOINTS OF OUR STUNNING AREA





28 - Looking SW for access to Tuffland Farm south of Seven Stones Cross



29 - Sea from north end of Blackberry Lane



30 - Towards Tuffland Farm from B3392



31 - Sea from B3392 south of Seven Stones Cross



32 - Towards Dartmoor from B3392 to north of Seven Stones Cross



33 - Looking west towards Knowle Farm



 $34\mbox{ - To the NW from north of Shoal of Furze}$



35 - From road north of parish

